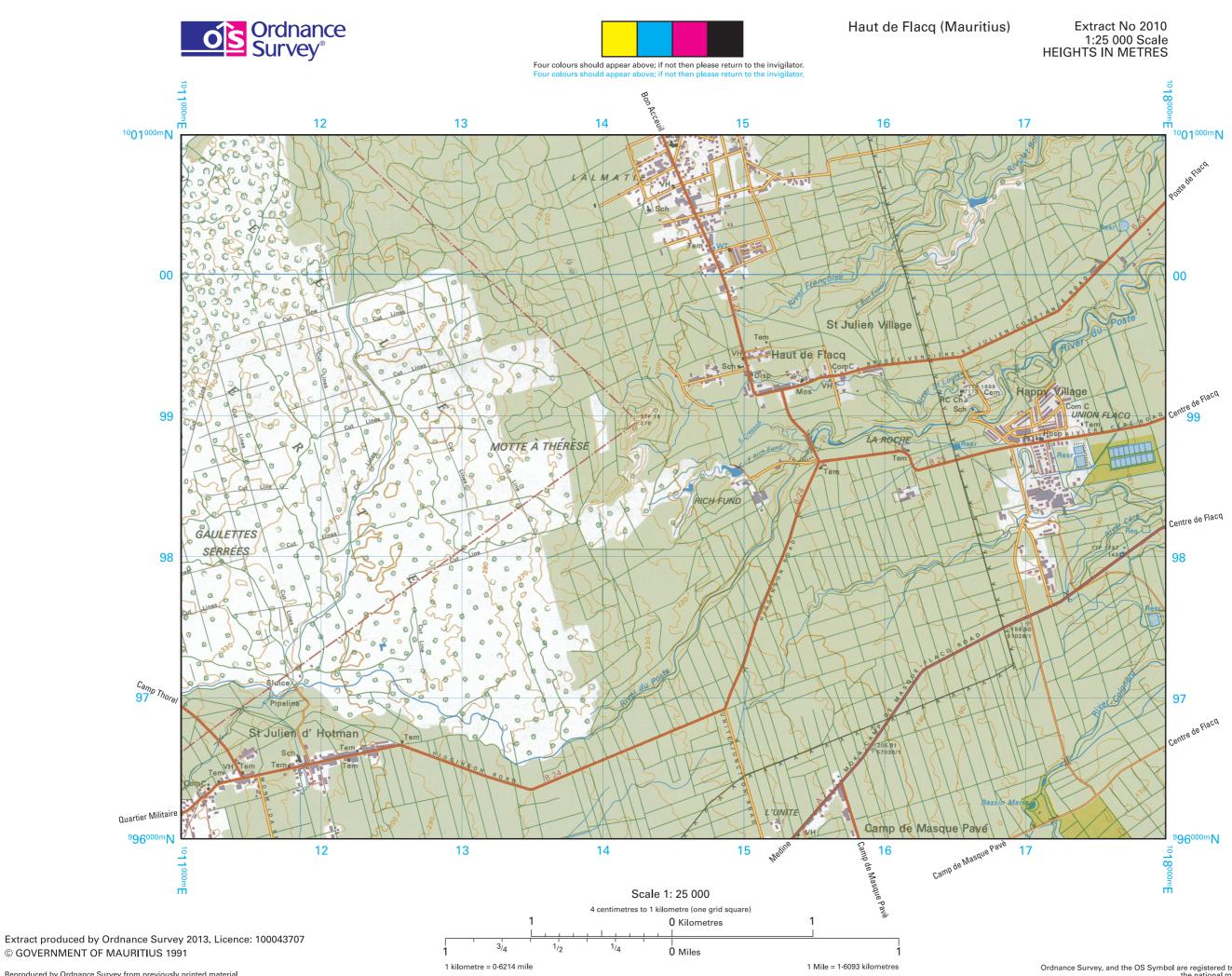
Survey Map

Please be aware, that in order to preserve the scale the map, if printed, should be printed in colour onto A3 paper.



Reproduced by Ordnance Survey from previously printed material (1:25 000 Series Y881(D.O.S.329) sheet 9 ROSE BELLE edition 6-OS 1991 with the kind permission of the Government of Mauritius).

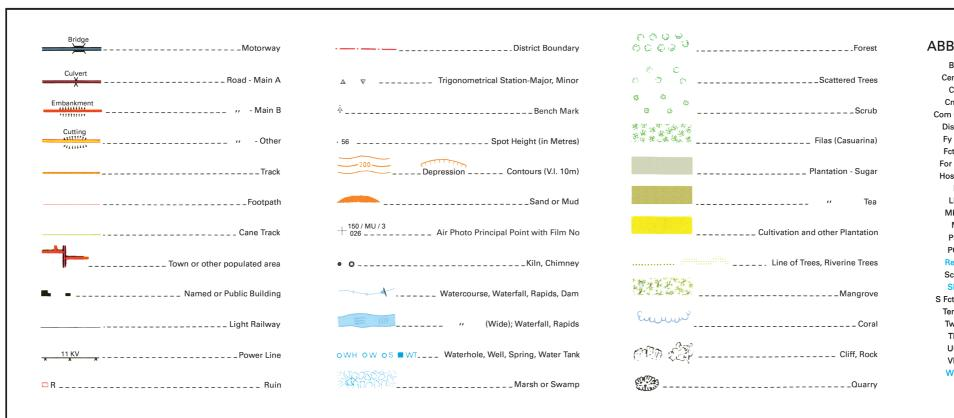
Ordnance Survey, and the OS Symbol are registered trademarks of Ordnance Survey, the national mapping agency of Great Britain. Reproduction in whole or in part by any means is prohibited without the prior written permission of Ordnance Survey and the Government of Mauritius. For educational use only.

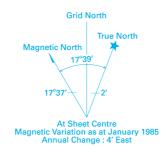




Haut de Flacq (Mauritius)

Four colours should appear above; if not then please return to the invigilator. Four colours should appear above; if not then please return to the invigilator.





Extract produced by Ordnance Survey 2013. Licence: 100043707 © GOVERNMENT OF MAURITIUS 1991

Reproduced by Ordnance Survey from previously printed material (1:25 000 Series Y881(D.O.S.329) sheet 9 ROSE BELLE edition 6-OS 1991 with the kind permission of the Government of Mauritius). Ordnance Survey, and the OS Symbol are registered trademarks of Ordnance Survey, the national mapping agency of Great Britain. Reproduction in whole or in part by any means is prohibited without the prior written permission of Ordnance Survey and the Government of Mauritius. For educational use only.

Extract No 2010 1:25 000 Scale HEIGHTS IN METRES

ABBREVIATIONS

Bn	Beacon
em	Cemetery
Ch	Church
nc	Clinic
n C	Community Centre
isp	Dispensary
γP	Ferry (Pedestrian)
cty	Factory
r P	Forest Post
sp	Hospital
н	Hotel
LH	Lighthouse
/kt	Market
М	Mill
PS	Police Station
РО	Post Office
es	Reservoir
ch	School
SH	Sink Hole
cty	Sugar Factory
em	Temple
wr	Tower
τн	Town Hall
JC	Under Construction
٧H	Village Hall
VP	Water Pump