


Cambridge International Examinations Cambridge International Advanced Subsidiary and Advanced Level

### GEOGRAPHY

Paper 3 Advanced Physical Geography Options INSERT

9696/32 May/June 2018

1 hour 30 minutes



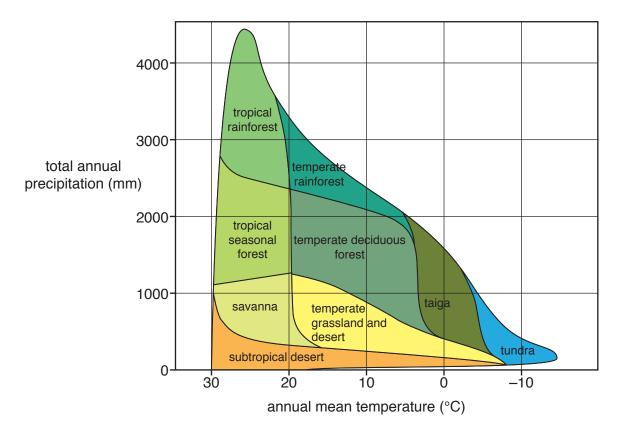
# READ THESE INSTRUCTIONS FIRST

This Insert contains all the resources referred to in the questions.

This document consists of 4 printed pages.



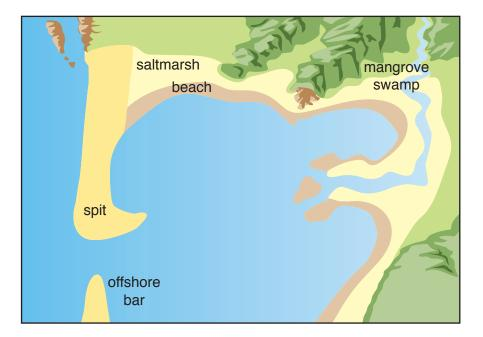
Fig. 1.1 for Question 1



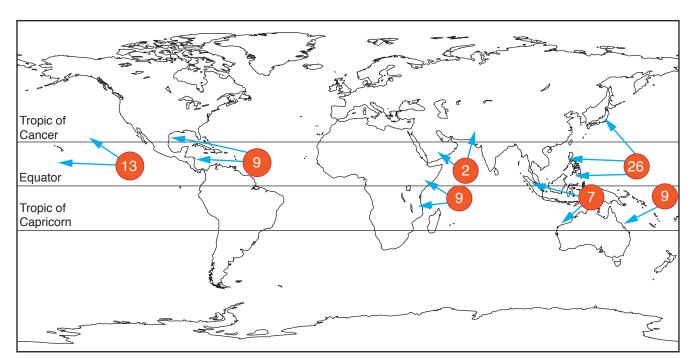
A model of total annual precipitation and annual mean temperature for ecosystems

Fig. 4.1 for Question 4

# A coastal environment







Global distribution of tropical storms (cyclones, hurricanes and typhoons)

Key

general direction of storm movement

9 avera

average number of tropical storms per year

### Fig. 10.1 for Question 10

#### An arid environment



Permission to reproduce items where third-party owned material protected by copyright is included has been sought and cleared where possible. Every reasonable effort has been made by the publisher (UCLES) to trace copyright holders, but if any items requiring clearance have unwittingly been included, the publisher will be pleased to make amends at the earliest possible opportunity.

To avoid the issue of disclosure of answer-related information to candidates, all copyright acknowledgements are reproduced online in the Cambridge International Examinations Copyright Acknowledgements Booklet. This is produced for each series of examinations and is freely available to download at www.cie.org.uk after the live examination series.

Cambridge International Examinations is part of the Cambridge Assessment Group. Cambridge Assessment is the brand name of University of Cambridge Local Examinations Syndicate (UCLES), which is itself a department of the University of Cambridge.