

# **Cambridge Assessment International Education**

Cambridge International Advanced Subsidiary and Advanced Level

GEOGRAPHY 9696/33

Paper 3 Advanced Physical Geography Options

October/November 2019

**INSERT** 

1 hour 30 minutes

#### **READ THESE INSTRUCTIONS FIRST**

This Insert contains all the resources referred to in the questions.



Fig. 1.1 for Question 1

A landform in a tropical environment




Fig. 4.1 for Question 4

# A model of a coastal dune system

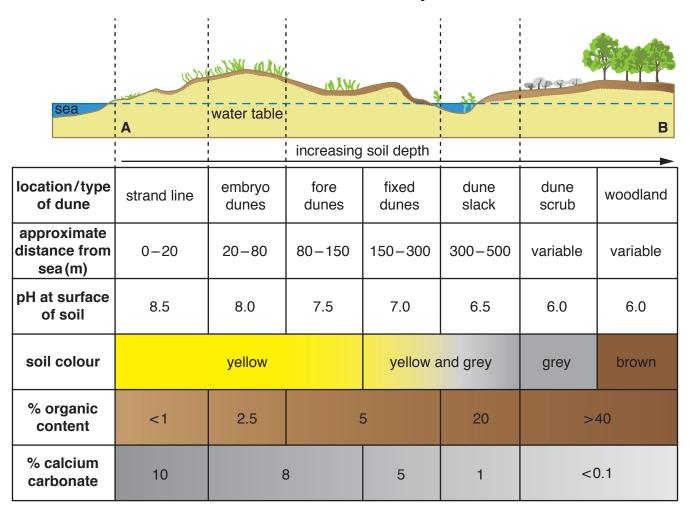


Fig. 7.1 for Question 7

The distribution of tornadoes in the USA, by state, in 2016

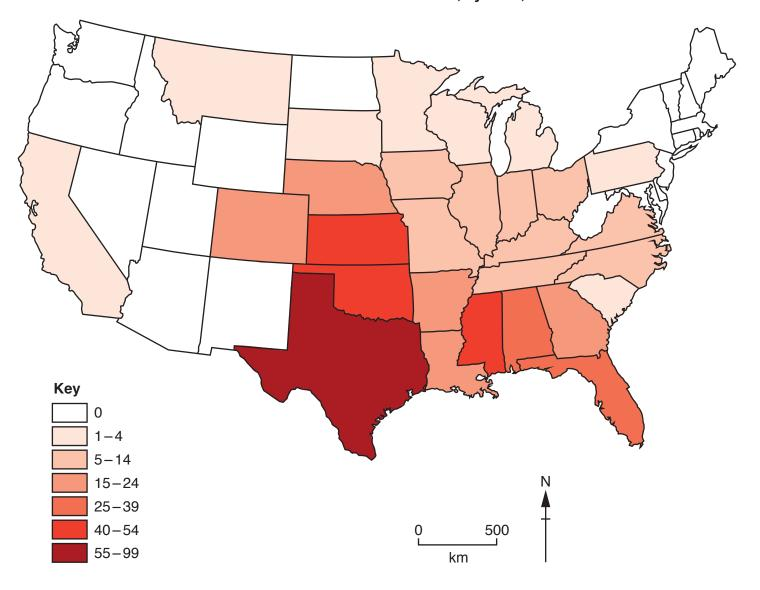



Fig. 7.2 for Question 7

### The names of the states



Fig. 10.1 for Question 10

# Some landforms in a hot arid environment



# **BLANK PAGE**

### **BLANK PAGE**

Permission to reproduce items where third-party owned material protected by copyright is included has been sought and cleared where possible. Every reasonable effort has been made by the publisher (UCLES) to trace copyright holders, but if any items requiring clearance have unwittingly been included, the publisher will be pleased to make amends at the earliest possible opportunity.

To avoid the issue of disclosure of answer-related information to candidates, all copyright acknowledgements are reproduced online in the Cambridge Assessment International Education Copyright Acknowledgements Booklet. This is produced for each series of examinations and is freely available to download at www.cambridgeinternational.org after the live examination series.

Cambridge Assessment International Education is part of the Cambridge Assessment Group. Cambridge Assessment is the brand name of the University of Cambridge Local Examinations Syndicate (UCLES), which itself is a department of the University of Cambridge.