



## UNIVERSITY OF CAMBRIDGE INTERNATIONAL EXAMINATIONS General Certificate of Education Ordinary Level International General Certificate of Secondary Education

Tidge con

### **BANGLADESH STUDIES**

7094/02 0449/02

Paper 2 Environment and Development of Bangladesh

May/June 2008

1 hour 30 minutes

Additional Materials: Answer Booklet/Paper

### **READ THESE INSTRUCTIONS FIRST**

If you have been given an Answer Booklet, follow the instructions on the front cover of the Booklet.

Write your Centre number, candidate number and name on all the work you hand in.

Write in dark blue or black pen.

You may use a soft pencil for any diagrams, graphs or rough working.

Do not use staples, paper clips, highlighters, glue or correction fluid.


Answer three questions.

Sketch maps and diagrams may be drawn to illustrate an answer.

You are advised to spend about 30 minutes on each question.

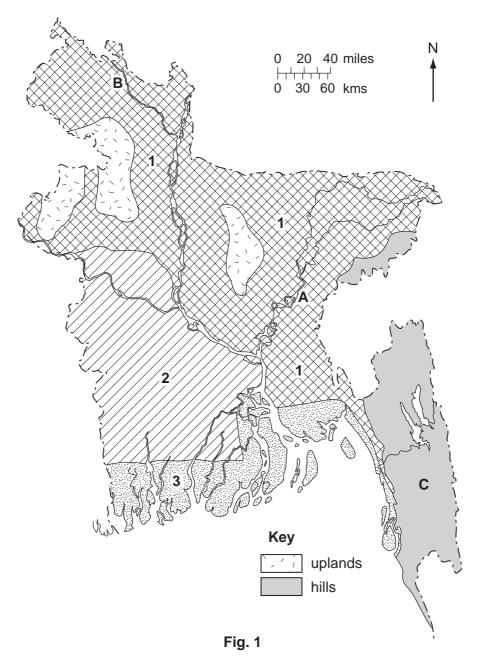
At the end of the examination, fasten all your work securely together.

The number of marks is given in brackets [ ] at the end of each question or part question.



# Answer any THREE questions. Answer ALL parts of the questions you choose.

1 (a) Study Fig. 1, a physical map of Bangladesh.



- (i) Name the two rivers marked A and B.
- (ii) Name the area marked C. [1]
- (iii) There are **three** main types of plain. These are numbered 1, 2 and 3 on the map.

  Name **each** type of plain.

  [3]
- (iv) For either area 1 or area 2, explain how this type of plain was formed. You may use a diagram to support your answer. [4]

www.PapaCambridge.com

[2]

**(b)** Study Fig. 2, showing the distribution of population in Bangladesh.

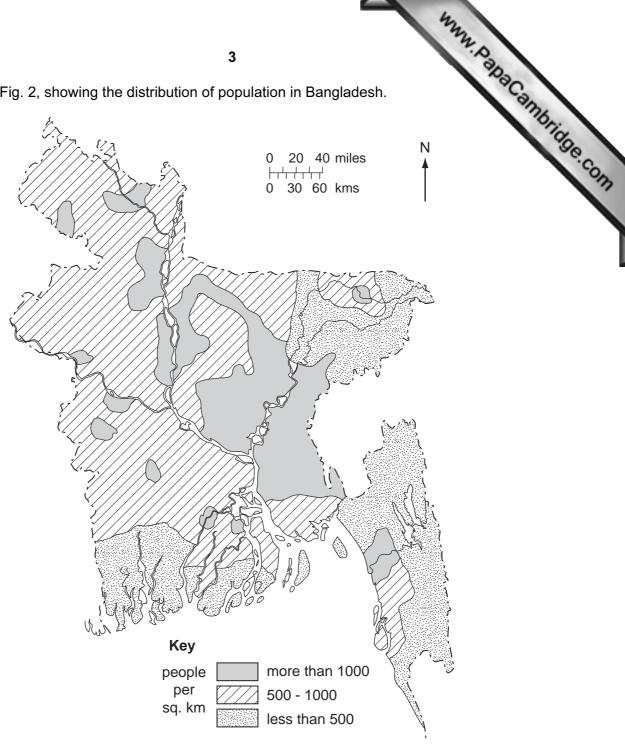


Fig. 2

- (i) Describe the distribution of the least densely populated areas (less than 500 people per sq km). [3]
- (ii) Describe the distribution of the most densely populated areas (more than 1000 people per sq km). [3]
- (iii) Compare Fig. 2 with Fig. 1. To what extent do the physical features of Bangladesh help to explain its population distribution? [3]

- (c) Consider these two opinions about flooding in Bangladesh:
  - A. Flooding causes many problems for the country.
  - B. Flooding brings many benefits to the country.
  - (i) State two pieces of evidence which support opinion A.
  - (ii) State **two** pieces of evidence which support opinion B. [2]
  - (iii) Which of the two opinions do you agree with the most? Give reasons for your answer. [2]

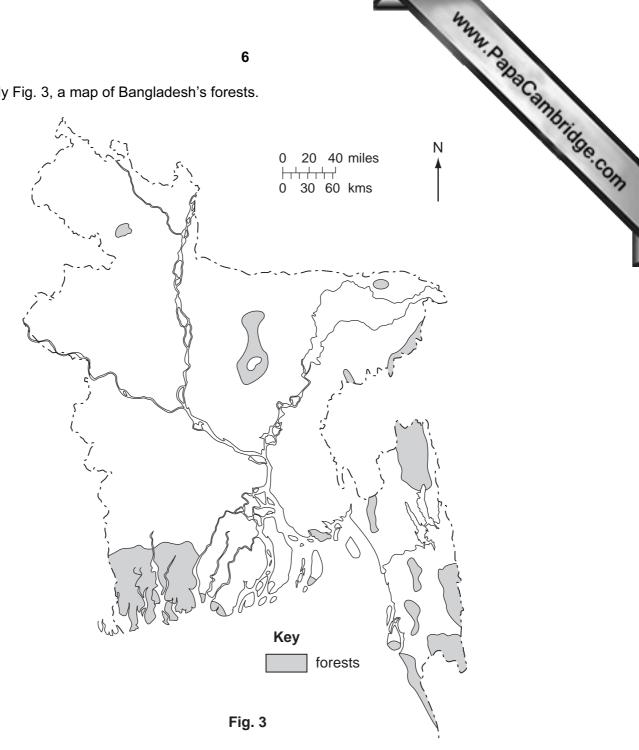
[Total: 25]

www.Papacambridge.com

5

**BLANK PAGE** 

www.PapaCambridge.com



- Describe the distribution of forests shown on the map. [3]
- Describe **two** types of forest in Bangladesh. [4]
- [2] State where **each** type can be found in the country.
- (iv) Describe four uses of the forests. [2]

(b) Study Fig. 4, which shows how biomass can be used to produce gas.

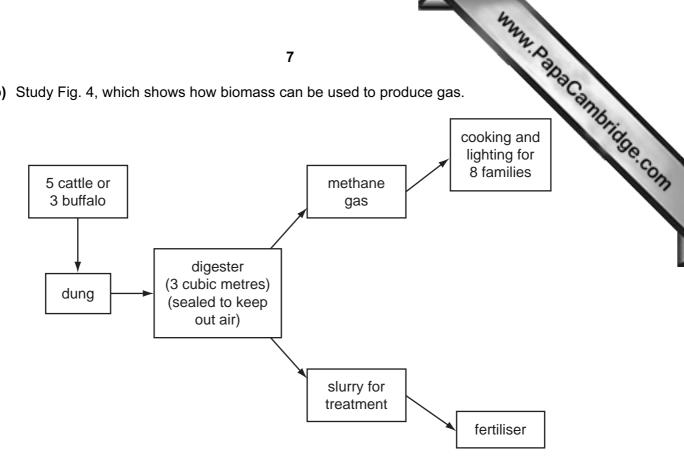



Fig. 4

- [2] (i) Explain what is meant by the term 'biomass'.
- (ii) Name two types of biomass found in Bangladesh other than dung. [2]
- (iii) Using Fig. 4, explain how a biomass digester works. [4]
- (c) Consider these two opinions about the use of biomass digesters in Bangladesh:
  - The widespread use of digesters could play a big role in helping to solve Bangladesh's energy problems.
  - B. Digesters are useful but they are not the answers to Bangladesh's energy problems.
  - (i) State two pieces of evidence which support opinion A. [2]
  - (ii) State **two** pieces of evidence which support opinion B. [2]
  - (iii) Which of the two opinions do you agree with the most? Give reasons for your answer. [2]

3 (a) Study Photograph A and the text below.



## Photograph A

Aisha is a client of the Grameen Bank, and raises poultry with a loan of 80 000 taka, which she needed to buy the hen house and the chickens.

The Grameen Bank was established as an alternative to traditional banking, providing credit and loans to the poor without the need for collateral. It also reduced the exploitation of the poor by money lenders.

This micro-credit scheme has created opportunities for self-employment among unemployed people in rural Bangladesh, allowing them to invest for the future.

- (i) Why did Aisha take out a loan? [1]
- (ii) Why might Aisha have chosen the Grameen bank rather than a traditional bank? [3]
- (iii) Describe how the Grameen bank works. [4]
- (iv) How does micro-credit help both people like Aisha and also the economy of [3] Bangladesh?

(b) Study Fig. 5, which shows how much money each sector contributed to economy in 1988 and 2005. (The figures are in constant 1996 prices).    Sector									
Sector	1988 earnings (millions taka)	2005 earnings (millions taka)	% change 1988 to 2005						
Agriculture	338	560	+165%						
Construction	69	232	+336%						
Electricity, gas and water	14	42	+300%						
Manufacturing	141	424	+300%						
Mining	10	29	+290%						
Trade	139	361	+260%						
Transport and communications	108	256	+237%						
Other	317	637	+201%						
Income from abroad	28	151	+539%						
Total	1164	2692	Average +232%						

Fig. 5

- (i) List the top **five** sectors for 2005 in order of the amount of money they earned. [2]
- (ii) Which sector increased the most
  - in proportion?

- in amount? [2]

- (iii) Choose either agriculture or manufacturing from Fig. 5 and explain the reasons for its growth between 1988 and 2005. [3]
- (c) All sectors in Bangladesh have a significant share of informal activities, which are known as the 'informal economy'.
  - (i) What is the 'informal economy'? [2]
  - (ii) Give four examples of jobs in the informal economy. [1]
- (d) Consider the following opinion:

'The informal economy should be encouraged as the best way for Bangladesh to develop.'

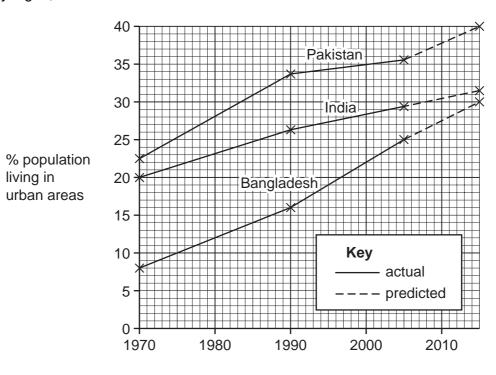
- (i) Give **two** pieces of evidence that support this opinion. [2]
- [2] (ii) Give **two** pieces of evidence that do not support this opinion.

4 (a) Study Fig. 6, which shows rates of population growth for six countries.

	Bangladesh	Brazil	China	India	Nigeria	Pak On
% Rate of growth 1985 to 2000	2.4	1.6	1.2	1.9	2.9	2.7
% Rate of growth 2000 to 2015 (predicted)	1.8	1.1	0.6	1.4	2.3	2.4

Fig. 6

- (i) Which country is expected to have the fastest population growth between 2000 and 2015?
- (ii) Which country is expected to have the fastest overall population growth between 1985 and 2015? [1]
- (iii) State **three** factors that affect the rate of population growth. [3]
- (iv) For **one** of these factors, explain how it affects population growth in Bangladesh. [3]
- **(b)** Study Fig. 7, which shows trends in urbanisation.



- Fig. 7
- (i) Describe how urbanisation in Bangladesh grew between 1970 and 2005.
- (ii) Compare the trends in urbanisation in Bangladesh with those in Pakistan and India between 1970 and 2015. [4]

[2]

www.PapaCambridge.com (c) Dhaka had a population of 12 million in 2005. It is predicted to have a population 21 million by 2015. This would make Dhaka the fourth biggest city in the world.

Explain why Dhaka is growing so fast.

- (d) Consider these two opinions about the growth of cities in Bangladesh:
  - A. It is good for Bangladesh to have large cities that are rapidly growing.
  - It is better for Bangladesh if people stay in the countryside rather than move to cities.
  - (i) Give **two** arguments that support opinion A. [2]
  - (ii) Give two arguments that support opinion B. [2]
  - (iii) Which of the two opinions do you agree with the most? Give reasons for your answer. [2]

5 (a) Study Fig. 8, which shows the rate of global warming between 1900 and 2050 (b)

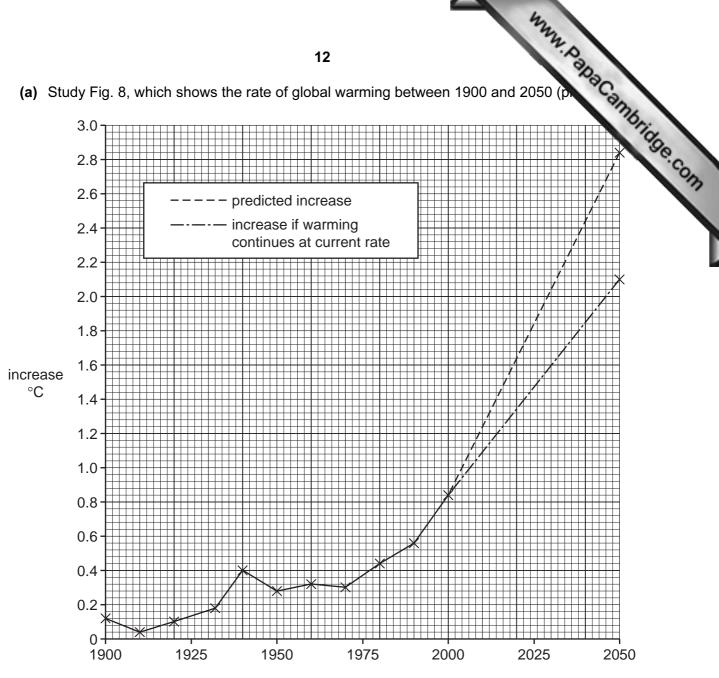


Fig. 8

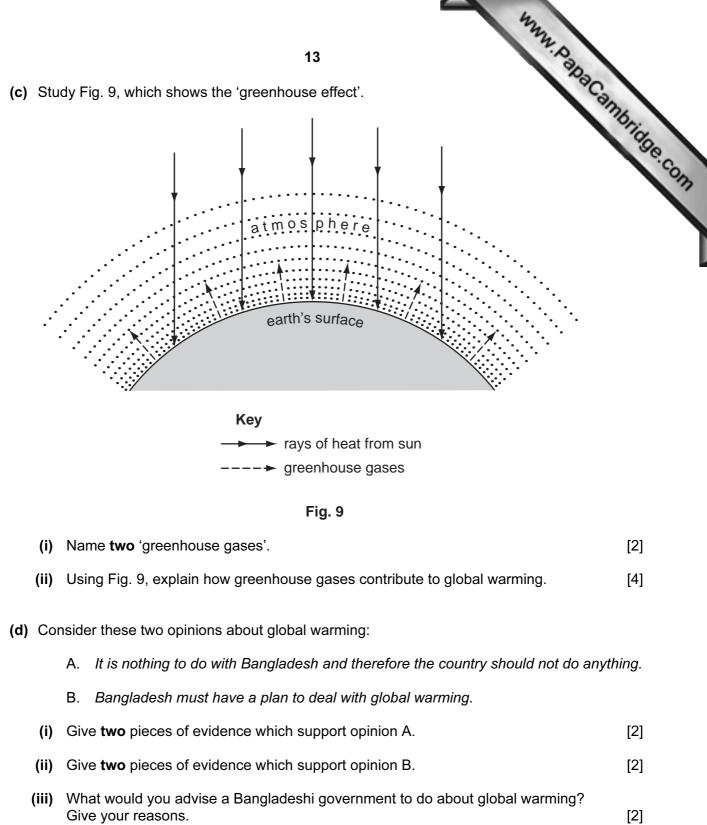
(i) By how much did temperatures rise between 1970 and 2000? [1]

Global rise in average temperatures

- (ii) Describe the changes that took place between 1900 and 2000. [3]
- (iii) By how much are temperatures predicted to increase between 2000 and 2050? [1]
- (iv) Why is the temperature predicted to rise faster between 2000 and 2050 than it did between 1950 and 2000? [2]

[6]

(b) How may Bangladesh be affected by global warming?



14

**BLANK PAGE** 

www.PapaCambridge.com

**BLANK PAGE** 

www.PapaCambridge.com

16

### **BLANK PAGE**

www.PapaCambridge.com

Copyright Acknowledgements:

Question 3 Photograph A © Philippe Lissac / Panos Pictures.

Permission to reproduce items where third-party owned material protected by copyright is included has been sought and cleared where possible. Every reasonable effort has been made by the publisher (UCLES) to trace copyright holders, but if any items requiring clearance have unwittingly been included, the publisher will be pleased to make amends at the earliest possible opportunity.

University of Cambridge International Examinations is part of the Cambridge Assessment Group. Cambridge Assessment is the brand name of University of