

UNIVERSITY OF CAMBRIDGE INTERNATIONAL EXAMINATIONS General Certificate of Education Ordinary Level

GEOGRAPHY

Paper 2 INSERT 2217/23 May/June 2012

2 hours 15 minutes


READ THESE INSTRUCTIONS FIRST

This Insert contains Photograph A for Question 3, Fig. 10 for Question 7, and Figs 13 and 14 for Question 8.

The Insert is **not** required by the Examiner.

This document consists of 4 printed pages.





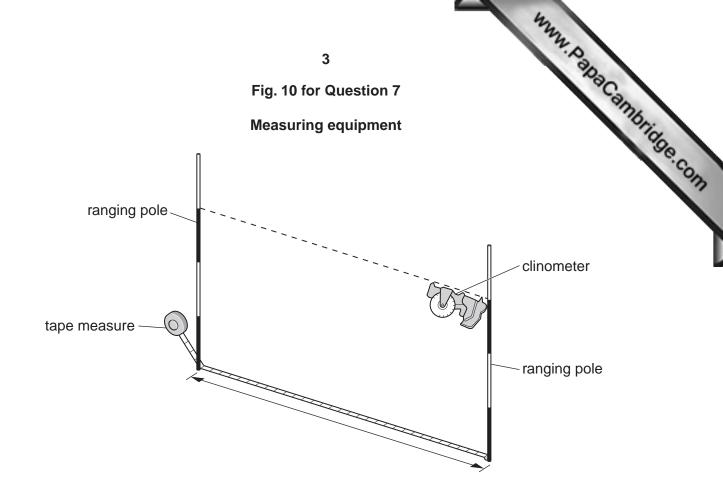
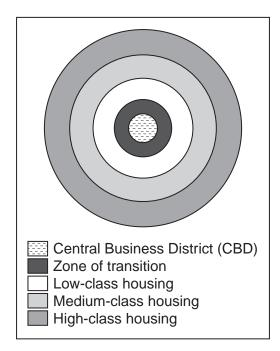
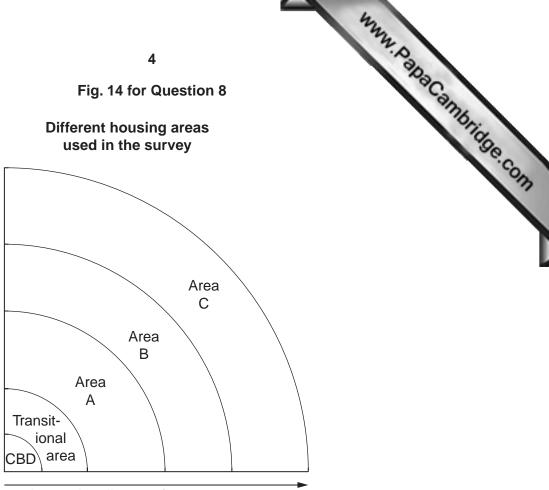


Fig. 13 for Question 8

Textbook model of land use





Increasing distance from town centre

Key

- Area A: terraced houses built around 1900
- Area B: semi-detached houses built in the 1930s
- Area C: detached houses built since 2000

University of Cambridge International Examinations is part of the Cambridge Assessment Group. Cambridge Assessment is the brand name of University of