

Cambridge International Examinations

Cambridge Ordinary Level

GEOGRAPHY 2217/12

Paper 1 October/November 2018


INSERT

1 hour 45 minutes

READ THESE INSTRUCTIONS FIRST

The Insert contains Figs. 3.2, 3.3 and 3.4 for Question 3, Fig. 5.2 for Question 5, and Figs. 6.2, 6.3, 6.4 and 6.5 for Question 6.

The Insert is **not** required by the Examiner.



CAMBRIDGE

International Examinations

Fig. 3.2 for Question 3



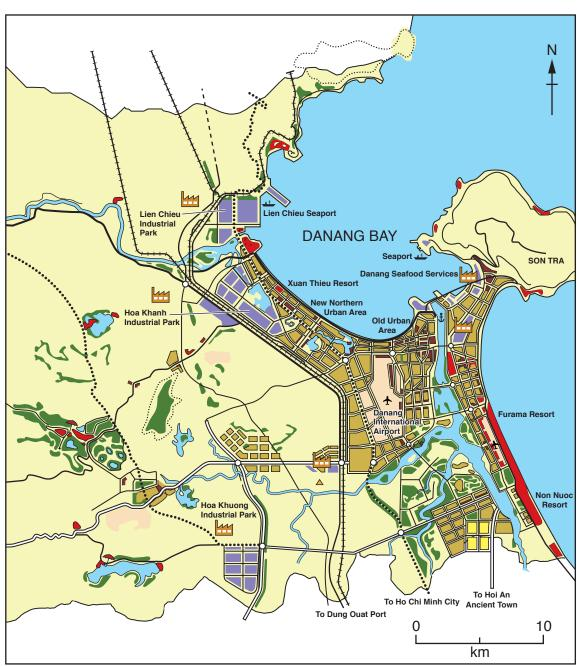
Fig. 3.3 for Question 3



Fig. 3.4 for Question 3



Fig. 5.2 for Question 5



Key

- land for industry
- public land
- land for tourism
- urban land
- farmland
- university village
- land for airport
- land for trees
- ★ airport

- Iandfill
- waterworks
- industrial park
- urban main road
- ····· Ho Chi Minh route
- --- railway
- national highway
- # river port

Fig. 6.2 for Question 6

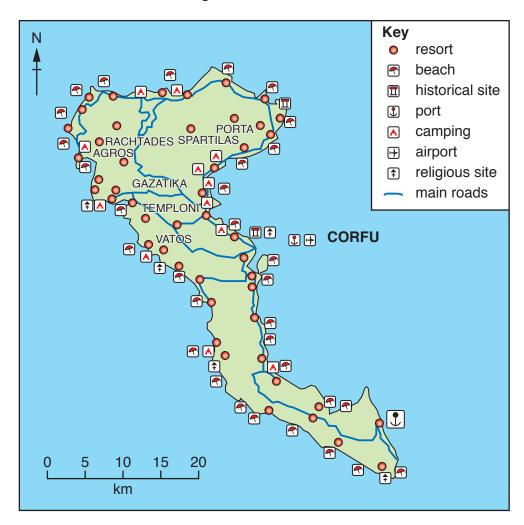


Fig. 6.3 for Question 6



Fig. 6.4 for Question 6



Fig. 6.5 for Question 6



Permission to reproduce items where third-party owned material protected by copyright is included has been sought and cleared where possible. Every reasonable effort has been made by the publisher (UCLES) to trace copyright holders, but if any items requiring clearance have unwittingly been included, the publisher will be pleased to make amends at the earliest possible opportunity.

To avoid the issue of disclosure of answer-related information to candidates, all copyright acknowledgements are reproduced online in the Cambridge International Examinations Copyright Acknowledgements Booklet. This is produced for each series of examinations and is freely available to download at www.cie.org.uk after the live examination series.

Cambridge International Examinations is part of the Cambridge Assessment Group. Cambridge Assessment is the brand name of University of Cambridge Local Examinations Syndicate (UCLES), which is itself a department of the University of Cambridge.