

Cambridge Pre-U

GEOGRAPHY

Paper 3 Geographical Issues

SPECIMEN INSERT

9768/03

For examination from 2020 2 hours 45 minutes

INFORM • This

INFORMATION

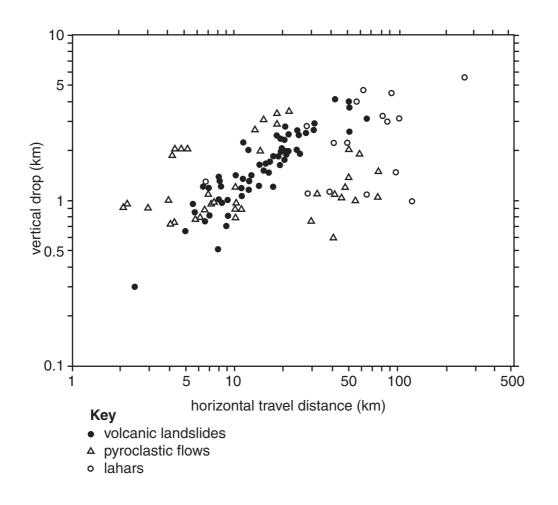
- This insert contains all the resources referred to in the questions.
- You may annotate this insert and use the blank spaces for planning. **Do not write your answers** on the insert.

This specimen paper has been updated for assessments from 2020. The specimen questions and mark schemes remain the same. The layout and wording of the front covers have been updated to reflect the new Cambridge International branding and to make instructions clearer for candidates.

This syllabus is regulated for use in England, Wales and Northern Ireland as a Cambridge International Level 3 Pre-U Certificate.

This document has 8 pages. Blank pages are indicated.

Fig. 1 for Question 1




The vertical drop and horizontal travel distance of three volcanic mass movement processes

Photograph A for Question 2



Flooding in Myanmar caused by tropical storm Nargis, May 2008

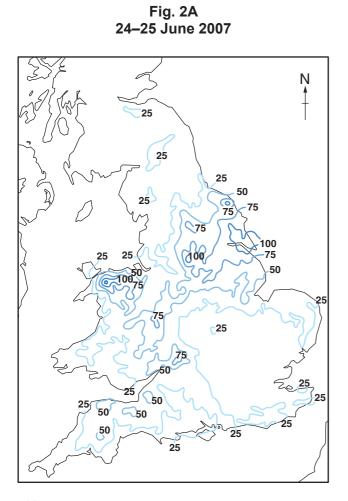
Tropical storm Nargis heading towards land

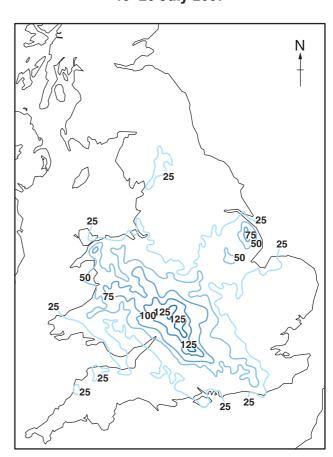


0 100 _____km

Figs 2A and 2B for Question 3

48 hour rainfall in millimetres over England and Wales





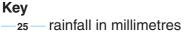
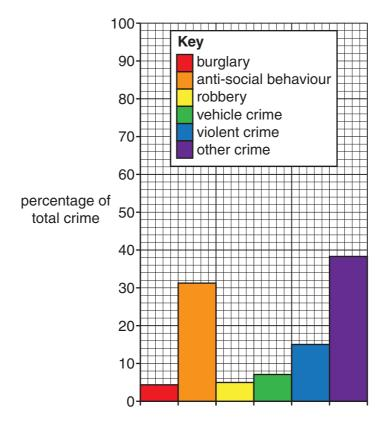


Fig. 2B 19–20 July 2007 Fig. 3A for Question 4

Relative incidence of crime in an outer suburb of Birmingham, June 2011





Relative incidence of crime in the central business and entertainment centre of Birmingham, June 2011

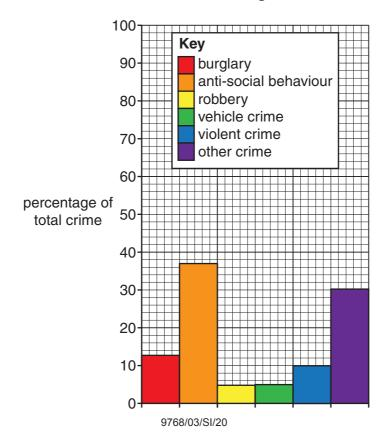


Fig. 4A for Question 5

7

Infant mortality rate for Africa, 2006

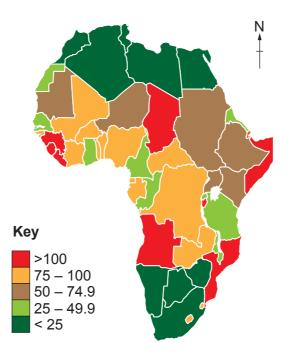
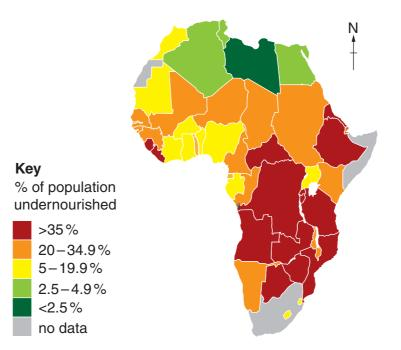
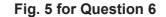
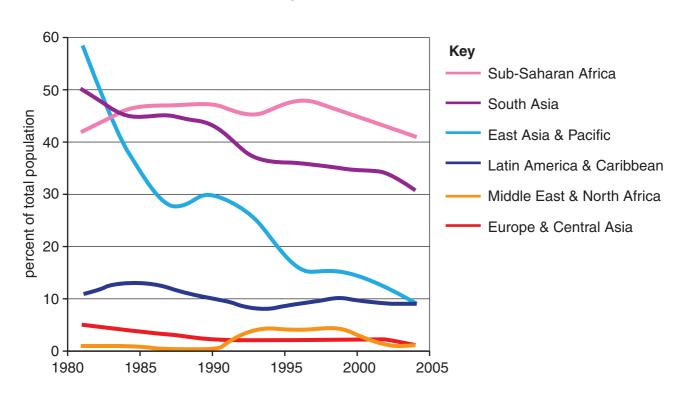


Fig. 4B for Question 5

Malnutrition rates for Africa, 2006







Percentage of total population living on less than US\$1.00 per day in selected regions of the world, 1981–2004

Copyright Acknowledgements:

Question 1	© A J Gerrard; Mountain Environments: An Examination of the Physical Geography of Mountains; The MIT Press; 1990.
Question 2 Photograph A	© Ref: BATCTX; Mark Pearson; Junk boat travels up the Ayeyarwady Delta after Cyclone Nargis struck Myanmar between the 2nd and 3rd of May 2008; www.alamy.com.
Question 2 Photograph B	© Tropical Cyclone Nargis (01B) in the Bay of Bengal; http://rapidfire.sci.gsfc.nasa.gov/gallery/?2008122-0501?Nargis. A2008122.0440.250m.jpg; 2008.
Question 3	© P Eden; <i>Great British Weather Disasters</i> ; Bloomsbury Publishing; 2008.
Question 4	© http://www.police.co.uk/crime/?g=Birmingham%20B1,%20UK; 2 August 2013.
Question 5	© http://en.wikipedia.org/wiki/File:Infant_Mortality_Rate_World_map.png; 2 August 2013.
Question 5	© http://en.wikipedia.org/wiki/File:Percentage_population_undernourished_world_map.PNG; 2 August 2013.
Question 6	© http://www.wri.org/files/wri/images/page_21b.preview.png; 2 August 2012.

Permission to reproduce items where third-party owned material protected by copyright is included has been sought and cleared where possible. Every reasonable effort has been made by the publisher (UCLES) to trace copyright holders, but if any items requiring clearance have unwittingly been included, the publisher will be pleased to make amends at the earliest possible opportunity.

Cambridge Assessment International Education is part of the Cambridge Assessment Group. Cambridge Assessment is the brand name of the University of Cambridge Local Examinations Syndicate (UCLES), which itself is a department of the University of Cambridge.